# 'Escarpment'



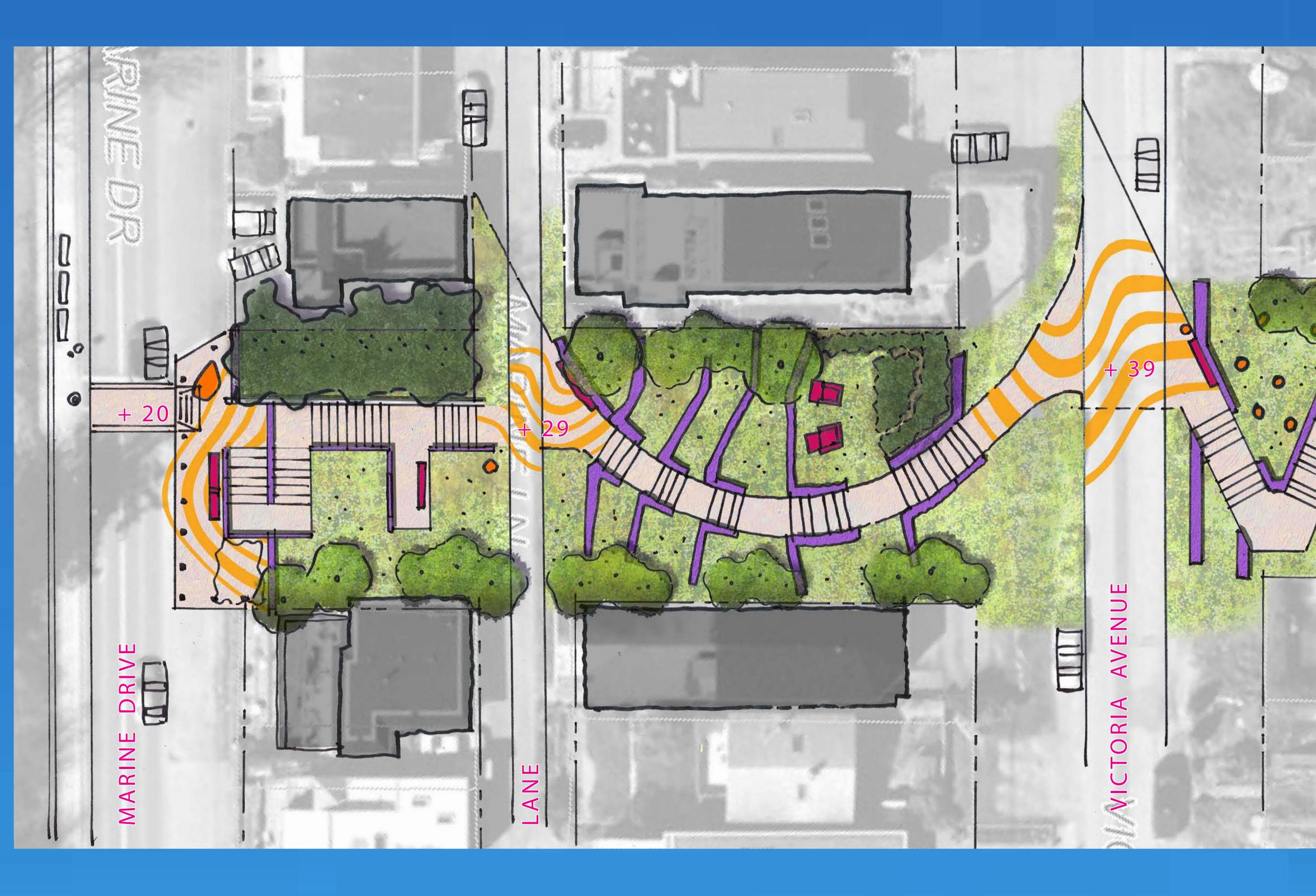






PUBLIC OPEN HOUSE

## From 'Beach to Bluff'



### E S C A R P M E N T

- Landing at Marine Drive
- Wayfinding Signage
- Possible Suspended Staircase
- Eagle Nest Viewpoint
- Coastal vegetation

### TERRACES

- Landings with Feature Paving
- Wayfinding Signage
- Gentle Stairs with Landings
- Gabion Walls Re-use Materials
- Lounge Chair Terrace
- Coastal Meadow
- Possible Community Gardens



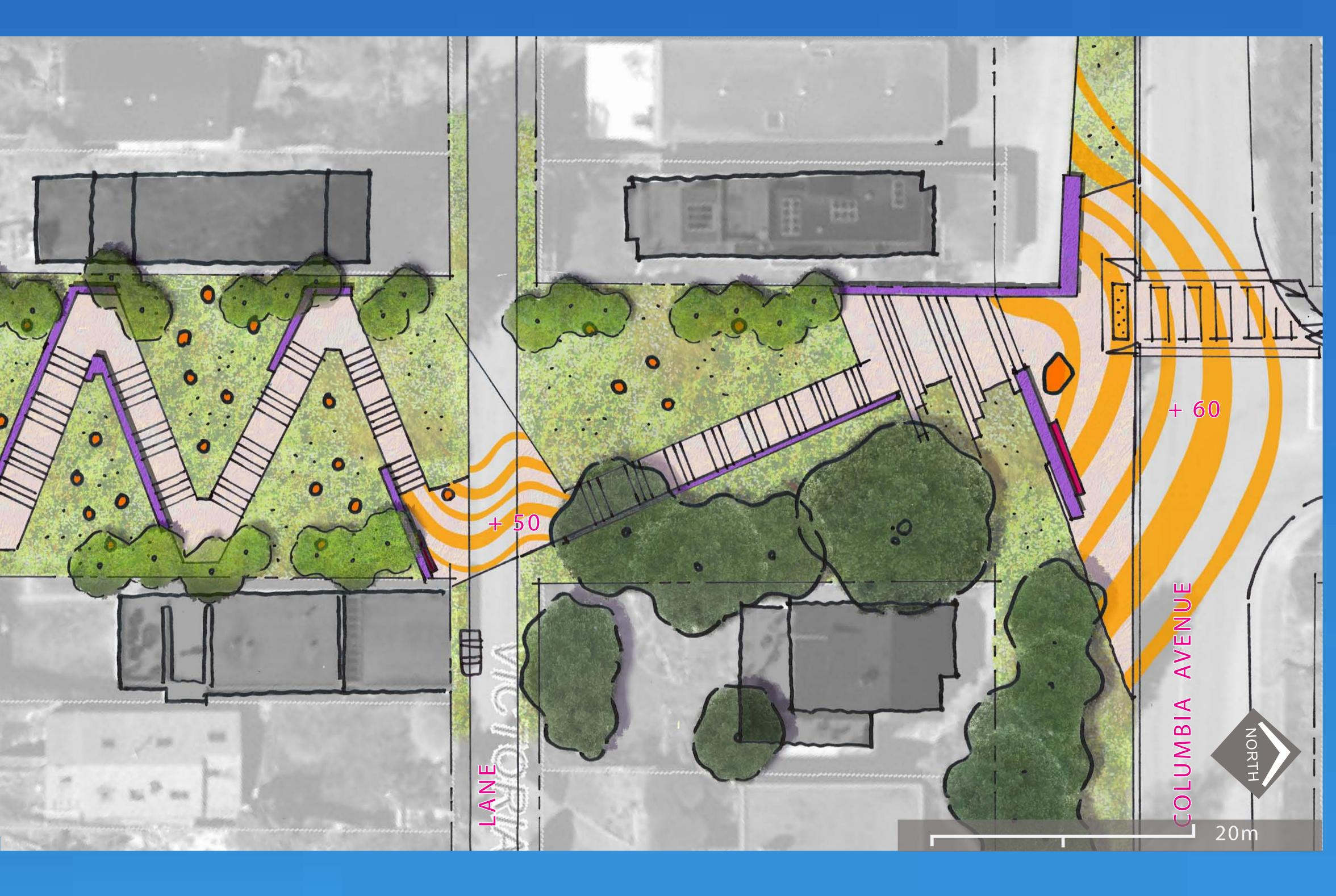




#### CONCEPT

The Centre Street Walkway has been referred to as the 'Hump' - the crest on the ridge dividing the East and the West. Our goal is to reveal and re-establish the connection from the Beach to the Bluff.

- Work with the Site
- Celebrate the View
- Design with Nature
- Create an Experience
- Make it Comfortable and Safe
- Enhance Privacy

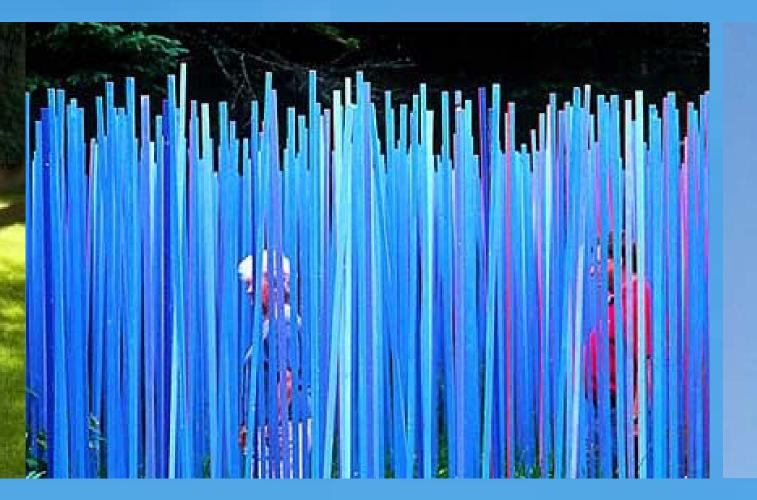


## REMNANT FOREST

- Landings with Feature Paving
- Wayfinding Signage
- Gentle Stairs with Landings
- Wildlife 'Totems' Driftwood
- Coastal Meadow

### B L U F F

- Landings with Feature Paving
- Wayfinding and Interpretive Signage
- Viewpoint to the Bay
- Gentle Stairs with Landings
- Coastal Meadow
- Retain Existing Trees
- Drinking Fountain (Pet Accessible)









WHITE ROCK


## 'Remnant Forest'











## The 'Bluff'







